	CIV-130
ATTORNEY OR PARTY WITHOUT ATTORNEY (Name, State Bar number, and address): Shawn Hagerty, Bar No. 182435/Sarah Christopher Foley, Bar No. 277233	FOR COURT USE ONLY
Best Best & Krieger LLP	
655 West Broaday, 15 th Floor	
San Diego, CA 92101	
TELEPHONE NO.: (619) 525-1300 FAX NO. (Optional): (619) 233-6118	
E-MAIL ADDRESS (Optional): Sarah.foley@bbklaw.com	
ATTORNEY FOR (Name): City of San Buenaventura	
•	+
SUPERIOR COURT OF CALIFORNIA, COUNTY OF Los Angeles	
STREET ADDRESS: 312 North Spring Street	
MAILING ADDRESS:	
CITY AND ZIP CODE: Los Angeles, CA 90012	
BRANCH NAME: Spring Street Courthouse	
PLAINTIFF/PETITIONER: Santa Barbara Channelkeeper	
DEFENDANT/RESPONDENT: State Water Resources Control Board	
NOTICE OF ENTRY OF JUDGMENT OR ORDER	CASE NUMBER: 19STCP01176
(Check one): UNLIMITED CASE (Amount demanded exceeded \$25,000) LIMITED CASE (Amount demanded was \$25,000 or less)	
TO ALL PARTIES :	
1. A judgment, decree, or order was entered in this action on (date): January 13, 2022	
2. A copy of the judgment, decree, or order is attached to this notice.	

Date: February 3, 2022

Sarah Christopher Foley

(TYPE OR PRINT NAME OF

ATTORNEY

PARTY WITHOUT ATTORNEY)

(SIGNATURE)

Sank

Page 1 of 2

PLAINTIFF/PETITIONER: Santa Barbara Channelkeeper

DEFENDANT/RESPONDENT: State Water Resources Control Board

CASE NUMBER: 19STCP01176

PROOF OF SERVICE BY FIRST-CLASS MAIL NOTICE OF ENTRY OF JUDGMENT OR ORDER

(NOTE: You cannot serve the Notice of Entry of Judgment or Order if you are a party in the action. The person who served the notice must complete this proof of service.)

the no	tice must complete this proof of service.)		
pla	n at least 18 years old and not a party to this action. ce, and my residence or business address is <i>(specify):</i> 01 N. Main Street, Ste 390, Walnut Creek, CA 949	a resident of or en	nployed in the county where the mailing took
	erved a copy of the Notice of Entry of Judgment or Order y prepaid and (check one):	enclosing it in a se	ealed envelope with postage
a. b.	deposited the sealed envelope with the United placed the sealed envelope for collection and p with which I am readily familiar. On the same deposited in the ordinary course of business wi	ssing for mailing, for rrespondence is pl	aced for collection and mailing, it is
3. The	e Notice of Entry of Judgment or Order was mailed:		
a.	on (date):		
b.	from (city and state):		
4. The	e envelope was addressed and mailed as follows:		
	Name of person served: ia File&ServeXpress & E-Mail - POS Attached**	Name of person se	rved:
	Street address:	Street address:	
	City:	City:	
	State and zip code:	State and zip code:	
b.	Name of person served:	Name of person se	erved:
	Street address:	Street address:	
	City:	City:	
	State and zip code:	State and zip code:	
	Names and addresses of additional persons served	attached. <i>(You ma</i>	y use form POS-030(P).)
 5. Nur	mber of pages attached <u>56</u> .	•	. , ,
	re under penalty of perjury under the laws of the State	alifornia that the for	egoing is true and correct.
	February 3, 2022		
		Λ	1
		lier	Uylay .
Irene I	SIAS (TYPE OR PRINT NAME OF DECLARANT)		(SIGNATURE OF DECLARANT)

PLAINTIFF/PETITIONER: Santa Barbara Channelkeeper CASE NUMBER: 19STCP01176 DEFENDANT/RESPONDENT: State Water Resources Control Board

PROOF OF SERVICE BY FIRST-CLASS MAIL NOTICE OF ENTRY OF JUDGMENT OR ORDER

		E: You cannot serve the Notice of En notice must complete this proof of ser		r Order if you are a party in the action. The person who served
1.	pla	am at least 18 years old and not a party ace, and my residence or business addi 001 N. Main Street, Ste 390, Walnut	ress is (specify):	m a resident of or employed in the county where the mailing took
2.	full	lly prepaid and (check one):	-	by enclosing it in a sealed envelope with postage
	a. b.	placed the sealed envelope for with which I am readily familiar.	collection and prod	ntes Postal Service. Elessing for mailing, following this business's usual practices, Electronary correspondence is placed for collection and mailing, it is the United States Postal Service.
3.	Th	ne Notice of Entry of Judgment or Order	was mailed:	
	a.	. on <i>(date):</i>		
	b.	. from (city and state):		
4.	Th	ne envelope was addressed and mailed	as follows:	
		. Name of person served: Via File&ServeXpress & E-Mail - PC	c. S Attached**	Name of person served:
		Street address:		Street address:
		City:		City:
		State and zip code:		State and zip code:
	b.	. Name of person served:	d.	Name of person served:
		Street address:		Street address:
		City:		City:
		State and zip code:		State and zip code:
		Names and addresses of additional	l persons served ar	e attached. (You may use form POS-030(P).)
5.	Nu	umber of pages attached <u>56</u> .		
١d	ecla	are under penalty of perjury under the la	aws of the State of 0	California that the foregoing is true and correct.
Da	te:	February 3, 2022		
Ire	ne	s Islas		P
		(TYPE OR PRINT NAME OF DECLARAN	IT)	(SIGNATURE OF DECLARANT)

[Proposed] Order Establishing Watershed and Basin Boundaries

82470.00018\34555212.5

PLEASE TAKE NOTICE that on December 9, 2021 at 2:30 p.m. and on December 13, 2021 at 4:00 p.m., in Department S10 of the Los Angeles County Superior Court, this Court held Order to Show Cause hearings as to why the Court should not issue an order establishing (1) the boundaries of the Ventura River Watershed (Watershed), as defined by the U.S. Geological Survey (USGS) National Hydrography Dataset and Watershed Boundary Dataset and (2) the boundaries of the Watershed's four groundwater basins, as defined by the California's Department of Water Resources (DWR) in Bulletin 118, in advance of the Phase 1 Trial.

THIS COURT ORDERS as follows:

- 1. Watershed Boundaries. The boundaries of the Ventura River Watershed (Watershed) are the boundaries defined by the U.S. Geological Survey (USGS)

 National Hydrography Dataset and Watershed Boundary Dataset as 10-digit

 Hydrologic Unit Code (HUC) 1807010101 Ventura River Watershed as of the date of this order. USGS may adjust these boundaries from time to time, and the Court may amend this order in the future to adjust the Watershed boundaries based on new or additional information, as necessary. This order is without prejudice to any party arguing that the Court needs to consider the adjacent Santa Clara River Watershed before making any final determination in Phase 1 Trial.
- 2. Groundwater Basin Boundaries. There are four DWR-defined groundwater basins and subbasins (basin numbers 4-1, 4-2, 4-3.01, and 4-3.02) located wholly or partially within the Watershed, and their lateral boundaries are defined by DWR's Bulletin 118 as of the date of this order and as more fully set forth below. DWR may adjust these boundaries from time to time through updates to Bulletin 118 or through the process set forth in Code of Civil Procedure section 841. This order is without prejudice to any party arguing that the Court needs to consider the adjacent Santa Clara River Watershed before making any final determination in Phase 1 Trial.

1	a.	The boundaries of basin 4-1 the Upper Ojai Valley Groundwater Basin
2		(Upper Ojai Basin) are the boundaries defined by DWR in Bulletin 118.
3		The Bulletin 118 – Update 2020 basin boundaries description, including a
4		map, for the Upper Ojai Basin is attached hereto as Exhibit 1.
5	b.	The boundaries of basin 4-2, the Ojai Valley Groundwater Basin (Ojai
6		Basin) are the boundaries defined by DWR in Bulletin 118. The Bulletin
7		118 – Update 2020 basin boundaries description, including a map, for the
8		Ojai Basin is attached hereto as Exhibit 2.
9	c.	The boundaries of basin 4-3.01, the Ventura River Valley – Upper
10		Ventura River Subbasin (Upper Ventura Basin) are the boundaries
11		defined by DWR in Bulletin 118. The Bulletin 118 – Update 2020 basin
12		boundaries description, including a map, for the Upper Ventura Basin is
13		attached hereto as Exhibit 3.
14	d.	The boundaries of basin 4-3.02, the Ventura River Valley – Lower
15		Ventura River Subbasin (Lower Ventura Basin) are the boundaries
16		defined by DWR in Bulletin $118.^{1}$ The Bulletin $118-$ Update 2020 basin
17		boundaries description, including a map, for the Lower Ventura Basin is
18		attached hereto as Exhibit 4.
19		
20	IT IS SO ORD	ERED.
21		
22		
23		
24		a determination as to the lateral boundaries of the groundwater basins as defined in
25	definable bottom, if any, of	ting any specific determination as to the definition in Bulletin 118 regarding the depth or the Lower Ventura Basin. The Court is expressly reserving issues raised by Cross-
26	employed for oil and gas-re	C regarding the connectivity of the Lower Ventura Basin with geologic formations lated operations and the "exempt aquifer" below the Lower Ventura Basin as defined by of Conservation Geologic Energy Management Division and the U.S. Environmental
27	Protection Agency under th	e federal Safe Drinking Water Act. Such questions shall be reserved for future phases of dressed by stipulation of the parties.
28	ane trial, it not otherwise au	aressed of supulation of the parties.

- 3 -

4-001 UPPER OJAI VALLEY

Basin Boundaries Description

2003

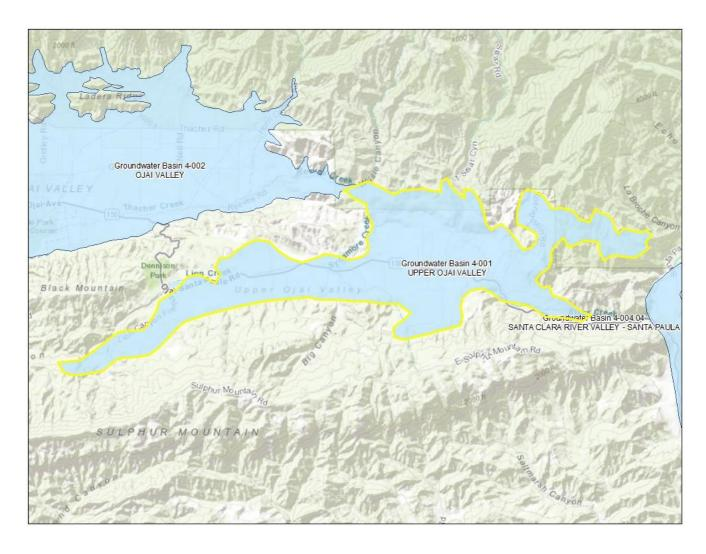
• County: Ventura

• Surface Area: 3,800 acres (5.9 square miles)

Summary

The Upper Ojai Valley Groundwater basin is bounded by the Ojai Valley Groundwater Basin on the north, the Topatopa Mountains on the east, Sulfur Mountain on the south, and near impermeable rocks of the Santa Ynez Mountains elsewhere. The valley is drained westward by Lion Canyon into San Antonio Creek and eastward by Sisar Creek to Santa Paula Creek.

4-001 - OJAI VALLEY



Map Link

References

This table contains the reference listings for the citations noted in the Summary. Each reference contains the name of the reference and the publication date. For more information, email sgmps@water.ca.gov.

<u>Citation</u>	Pub Date

4-002 OJAI VALLEY

Basin Boundaries Description

2016

Summary

The Ojai Valley groundwater basin is located in the central-western portion of Ventura County. The basin is bound on the north by consolidated rocks of the Topatopa Mountains. The easternmost portion of the basin is separated from the adjacent Upper Ojai Valley groundwater basin by the San Cayetano fault. The basin is bound on the south by the Santa Ana fault and the consolidated rocks of Black Mountain. A surface water divide and a subsurface bedrock ridge that forms a groundwater divide separates the basin from the adjoining Upper Ventura River subbasin to the west. South of the Santa Ana fault, thin terrace deposits underlain by bedrock and lacking direct subsurface hydraulic connection with the basin are excluded from the basin. These alluvial terrace deposits have little to no significant groundwater storage capacity. The boundary is defined by 13 segments detailed in the descriptions below.

Segment Descriptions

This table describes each line segment composing the basin boundary polygon for this basin. It includes fields describing the segment label, segment type, segment description, and cited reference. For more information, email sgmps@water.ca.gov.

Segment Label	Segment Type	<u>Description</u>	Ref
1-2	- Alluvial	Begins from point (1) and crosses the Quaternary alluvium to point (2).	{a}
2-3	E Alluvial	Continues from point (2) and follows the contact of Quaternary alluvium with various Tertiary sedimentary rocks to point (3).	{b}
3-4	- Alluvial	Continues from point (3) and crosses Quaternary alluvium to point (4).	{a}
4-5	E Alluvial	Continues from point (4) and follows the contact of Quaternary alluvium with Tertiary Cozy Dell Shale to point (5).	{b}
5-6	- Alluvial	Continues from point (6) and follows the contact of Quaternary alluvium with various Tertiary sedimentary rocks to point (7).	{b}
6-7	E Alluvial	Continues from point (5) and crosses Quaternary alluvium to point (6).	{a}
7-8	- Fault	Continues from point (7) and follows the San Cayetano fault to point (8).	{c}
8-9	E Alluvial	Continues from point (8) and follows the contact of Quaternary alluvium with various Tertiary sedimentary rocks to point (9).	{b}
9-10	- Fault	Continues from point (9) and follows the Santa Ana fault to point (10).	{a}

10-11	E Alluvial	Continues from point (10) and follows the contact of Quaternary alluvium with Sespe Formation to point (11).	{d}
11-12	l Groundwater Divide	Continues from point (11) and follows a subsurface bedrock ridge and a surface divide to point (12).	{a}
12-1	E Alluvial	Continues from point (12) and follows the contact of Quaternary alluvium with various Tertiary sedimentary rocks and ends at point (1).	{d}
13-13	E Alluvial	Island within the basin boundary: begins from point (13) and follows the contact of the Quaternary alluvium with Coldwater Sandstone and Cozy Dell Shale and ends at point (13).	{b}

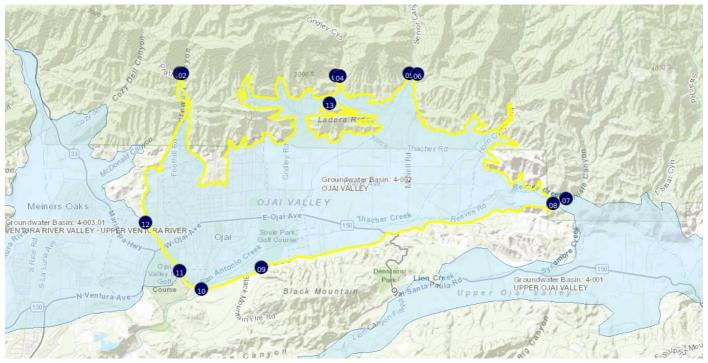
Significant Coordinates

This table contains the latitudes and longitudes of all the beginning and ending points of each segment comprising the basin boundary polygon for this basin. For more information, email sgmps@water.ca.gov.

<u>Point</u>	Latitude	Longitude
1	34.478450793	-119.254761878
2	34.478452261	-119.253960199
3	34.478005123	-119.215409106
4	34.477954846	-119.214341855
5	34.478460727	-119.196917412
6	34.478300258	-119.19480887
7	34.452385212	-119.157425748
8	34.451419976	-119.160576289
9	34.438199307	-119.234069884
10	34.433549061	-119.249251927
11	34.437432018	-119.254670854
12	34.44740611	-119.263274675
13	34.472303032	-119.216908514

Мар

4-002 OJAI VALLEY



Map Link

References

This table contains the reference listings for the citations noted in the segment description table. Each reference contains the name of the reference, in addition to the publication date. For more information, email sgmps@water.ca.gov.

Ref	Citation	Pub Date	Global ID
{a}	BBMRS	varies	45
{b}	California Department of Conservation, California Geologic Society (CGS), Geologic Map of the Ojai 7.5' Quadrangle, Ventura County, California: A Digital Database, Version 1.0, 1:24,000, S.S. Tan, P.J. Irvine, C.I. Gutierrez.ftp://ftp.consrv.ca.gov/pub/dmg/rgmp/Prelim_geo_pdf/Ojai_prelim.pdf	2005	78
{c}	California Geological Survey (CGS), Geologic Atlas of California Map No. 008, Los Angeles Sheet, , 1:250,000, Charles W. Jennings and Rudolph G. Strand.URL: http://www.quake.ca.gov/gmaps/GAM/losangeles/losangeles.html	1969	33
{d}	California Geological Survey (CGS), Geologic Map of the Matilija Quadrangle, 1:24,000, S.S. Tan and T.A. Jones.URL: http://www.conservation.ca.gov/cgs/rghm/rgm/Pages/preliminary_geologic_map s.aspx	2006	51

Footnotes

- I: Internal
- · E: External

4-003.01 VENTURA RIVER VALLEY – UPPER VENTURA RIVER

Basin Boundaries Description

2016

Summary

The Upper Ventura River groundwater subbasin is located in central-western Ventura County. The subbasin is bound on the north by impermeable rocks of the Santa Ynez Mountains. A subsurface bedrock ridge and groundwater divide separates the subbasin from the adjacent Ojai Valley groundwater basin to the east. The subbasin is bound on the southeast and the west by consolidated Tertiary sediments. The subbasin extends south in the Ventura River Valley to where it meets the Lower Ventura River subbasin at a narrow portion of the valley and at the approximate location of the Red Mountain fault. The subbasin boundary is defined by eleven (11) segments detailed in the descriptions below.

Segment Descriptions

This table describes each line segment composing the basin boundary polygon for this basin. It includes fields describing the segment label, segment type, segment description, and cited reference. For more information, email sgmps@water.ca.gov.

Segment Label	Segment Type	Description	Ref
1-2	E Alluvial	Begins at point (1) and generally follows the contact of Quaternary alluvium with various Tertiary sedimentary rocks to point (2).	{a}
2-3	Groundwater Divide	Continues from point (2) and follows a subsurface bedrock ridge, a groundwater divide, and a surface divide to point (3).	{b}
3-4	E Alluvial	Continues from point (3) and follows the contact of Quaternary alluvium with Sespe Formation to point (4).	{a}
4-5	- Fault	Continues from point (4) and follows an unnamed fault to point (5).	{c}
5-6	E Alluvial	Continues from point (5) and follows the contact of active alluvium and colluvium with lower permeability older alluvium to point (6).	{b}
6-7	- Fault	Continues from point (6) and follows the Santa Ana Fault to point (7).	{a}
7-8	E Alluvial	Continues from point (7) and follows the contact of active alluvium with older alluvium and various Tertiary sedimentary rocks to point (8).	{d}
8-9	ı Alluvial	Continues from point (8) and crosses the alluvium of the Ventura River valley at the Casitas Vista bridge to point (9).	{b}

9-10	E Alluvial	Continues from point (9) and generally follows the contact of Quaternary alluvium with various Tertiary sedimentary rocks to point (10).	{d}
10-11	E Alluvial	Continues from point (10) and crosses the older alluvium, excluding an area of thin alluvium and Sespe Formation in the west and including areas of thick alluvium in the east, to point (11).	{b}
11-1	E Alluvial	Continues from point (11) and generally follows the contact of Quaternary alluvium with various Tertiary sedimentary rocks and ends at point (1).	{d}

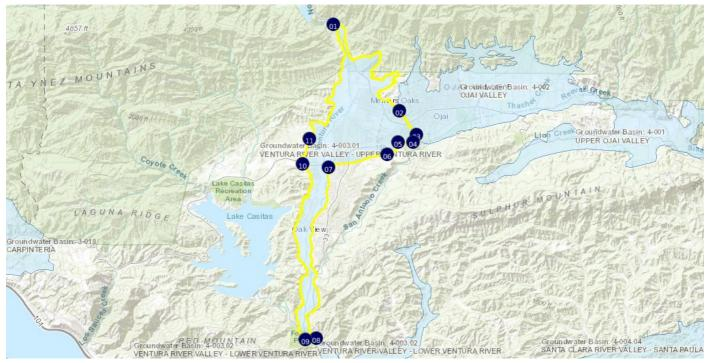
Significant Coordinates

This table contains the latitudes and longitudes of all the beginning and ending points of each segment comprising the basin boundary polygon for this basin. For more information, email sgmps@water.ca.gov.

<u>Point</u>	<u>Latitude</u>	<u>Longitude</u>
1	34.483285737	-119.296538818
2	34.44740611	-119.263274675
3	34.437432018	-119.254670854
4	34.434436555	-119.256415077
5	34.434229067	-119.263895252
6	34.429193615	-119.26953361
7	34.423808356	-119.299086585
8	34.352634947	-119.30500381
9	34.352287913	-119.310520285
10	34.425195196	-119.311964195
11	34.435726436	-119.308534536

Мар

4-003.01 VENTURA RIVER VALLEY - UPPER VENTURA RIVER



Map Link

References

This table contains the reference listings for the citations noted in the segment description table. Each reference contains the name of the reference, in addition to the publication date. For more information, email sgmps@water.ca.gov.

Ref	Citation	Pub Date	Global ID
{a}	California Geological Survey (CGS), Geologic Map of the Matilija Quadrangle, 1:24,000, S.S. Tan and T.A. Jones.URL:	2006	51
	http://www.conservation.ca.gov/cgs/rghm/rgm/Pages/preliminary_geologic_m aps.aspx		
{b}	BBMRS	varies	45
{c}	Minor, S.A., and Brandt, T.R., 2015, Geologic map of the southern White Ledge Peak and Matilija quadrangles, Santa Barbara and Ventura Counties, California: U.S. Geological Survey Scientific Investigations Map 3321, 34 p., 1 sheet, 1:24,000, https://dx.doi.org/10.3133/sim3321.	5/26/201 5	96
{d}	California Geological Survey (CGS), Geologic Compilation of Quaternary Surficial Deposits in Southern California, T.L. Bedrossian, P. Roffers, C.A. Hayhurst, J.T. Lancaster, and W.R. Short.URL: http://www.conservation.ca.gov/cgs/fwgp/Pages/sr217.aspx	2012	50

Footnotes

- I: Internal
- E: External

4-003.02 VENTURA RIVER VALLEY – LOWER VENTURA RIVER

Basin Boundaries Description

2003

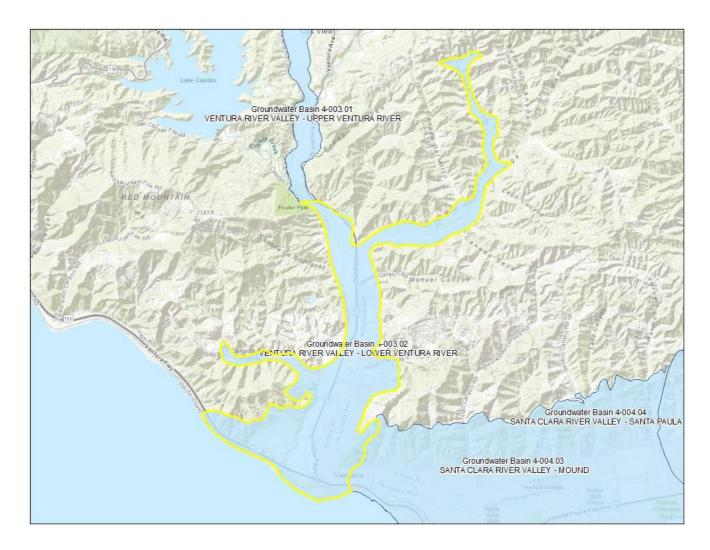
• County: Ventura

• Surface Area: 5,300 acres (8.3 square miles)

Summary

The Lower Ventura River Subbasin is bounded on the north by the Upper Ventura River Subbasin, on the south by the Pacific Ocean and Mound Subbasin of the Santa Clara River Valley Groundwater Basin, and elsewhere by near impervious rocks of the Santa Ynez Mountains (DPW 1933; Panaro 2000). The valley is drained by Canada Larga and the Ventura River.

4-003.02 – VENTURA RIVER VALLEY – LOWER VENTURA RIVER



Map Link

References

This table contains the reference listings for the citations noted in the Summary. Each reference contains the name of the reference and the publication date. For more information, email sgmps@water.ca.gov.

Citation	Pub Date
California Department of Public Works, Division of Water Resources (DPW). 1933. Ventura County Investigation. Bulletin 46.	1933
Panaro, D. 2000. Fox Canyon Groundwater Management Agency: Written Communication to R.R. Davis (DWR), March 21, 2000.	2000